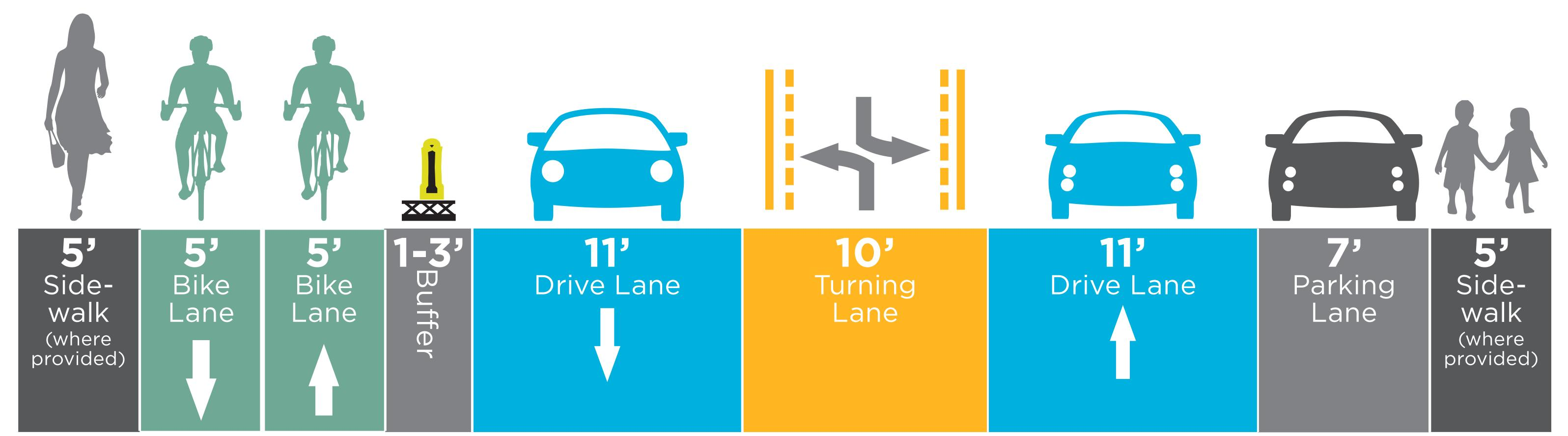


# **DESIGN GUIDELINES**

- Daily traffic along the corridor is under 25,000/day, except west of the I-87/I-287 merge and approaching downtown White Plains.
- **Over 3,000 crashes** were registered along Route 119 in the past 5 years (2012-2017), causing hundreds of injuries. 35 involved pedestrians or bicyclists, most of them crossing where there is no signal or crosswalk.
- Streets transporting less than 25,000/day can be supported with 1-lane per direction, and a central turning lane when needed.

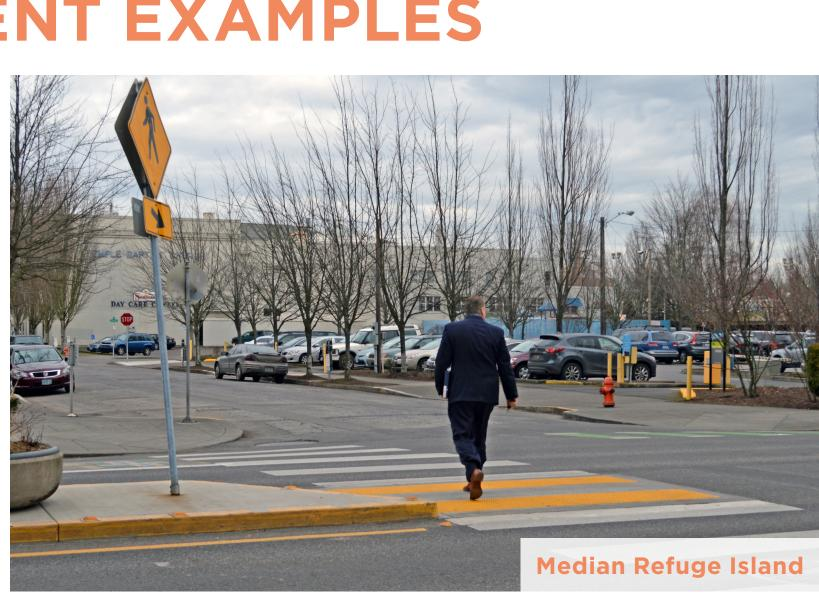
### MINIMUM LANE WIDTHS



### **PEDESTRIAN IMPROVEMENT EXAMPLES**









mage from Mike Cynecki, pedbikeimages.org

- Parking removal will not be recommended where current on-street and nearby off-street utilization is high.
- **Recommendations** will maintain traffic Level of Service E during peak hour.

## **STREETS AS PLACES**














## SAFETY **FIELD OF VISION**




**15 MPH** 



**20 MPH** 



**25 MPH** 



**30 MPH** 

## **STREET DESIGN**

